

ABN 81 400 525 630 PO Box 301 Dungog NSW 2420 info@drt.org.au | www.drt.org.au

Preparation of a Dungog Destination Management Plan

DRT commissioned Jenny Rand and Associates to prepare this plan. This plan provides the framework and direction for tourism development and investment in a locality.

The purpose of the plan and its use is outlined on page 4.

Jenny was already familiar with the region and spent time during 2020 consulting with the main organisations involved with tourism.

DRT is working closely with Dungog Shire Council in the preparation of the plan. Jenny recently presented this draft plan to a meeting of councillors.

It is now in a form which enables a wider review by interested individuals and organisations.

The timetable is:

- 14 December 2020 distribution to members of DRT and other interested individuals/organisations for review.
- 22 January 2021 close of review period, collation and consideration of responses.
- 1 February 2021 review by DRT Board and Jenny Rand & Associates and finalisation of the document.
- 5 February 2021 forward to Council for final review.
- 1 March 2021 final approval by DRT Board and distribution

Please review and provide feedback via email or a written statement by 22nd of January. Feedback should be emailed to <u>info@drt.org.au</u>

I am happy to discuss any aspect of the Plan at any time.

Regards

Cameron

AC Archer AM Chair Dungog Regional Tourism Inc. 11 December 2020 0427 202 948 65

6579aca@gmail.com

Attached to this is either a full copy of the draft plan or a copy of the power point presentation prepared to brief Council on in early December

DUNGOG SHIRE DRAFT DESTINATION MANAGEMENT PLAN

Purpose of the DMP

Sets direction and framework for the development and management of tourism in the Shire for the next 5 years.

Critical in sourcing funding

'Tourism is everyone's business'

Written from a Shire perspective – would like to see Council + DRT logos



Goals

The primary goals are to:

- Increase visitor expenditure within the Shire, with resultant economic and social benefits for the Shire community.
- Diversify the Shire's economy and build resilience.
- Improve the viability and sustainability of local businesses.
- Create employment.





0419448147



Outcomes

- Deliver on Council's Strategic Objectives Dungog Shire Community Strategic Plan 2030 and Local Strategic Planning Statement
- Growing visitor economy environmentally, economically and socially sustainable
- Increased appeal and competitiveness of Dungog Shire as a destination – in particular, to build the Shire's attraction and activity base.
- Higher profile / increased awareness of Dungog Shire from both a tourism and economic development perspective.
- Retention and protection of the lifestyle, heritage, cultural, landscape and environmental assets that underpin tourism.
- Increased public and private sector investment in appropriate and sustainable tourism products and facilities.



Consultation themes

- Importance of tourism to Shire economy.
- Dependence on natural assets + need to manage sustainably.



- Strong growth in the cycling, camping, touring caravan and RV and motorcycle (road and off-road) touring + COVID 19 impacts
- Vibrant and growing arts community creating opportunities for place-making, business development and events
- Great venues for events / good track record / accommodation constraints / dependence on volunteers
- Infrastructure, facilities and services need to be improved to accommodate growth in visitation and maximise benefits. / Recognition that Council and the land and water management agencies have limited funds and resources available for tourism infrastructure, facilities and marketing.
- The need for greater communication, cooperation and collaboration between key stakeholders .
- The costs and difficulties of obtaining planning approvals with Council and State Government policies perceived as a barrier to investment.
- Managing irresponsible and anti-social behaviour roads, State Forests, National Parks



Strengths / Assets to work with


- Proximity to population centres + international / domestic gateways
- National Parks, World Heritage listing, State Forests
- Rivers + Lostock & Chichester Dam
- Dungog Common, Pilchers Reserve
- Mountain biking emerging as a cycle destination
- Strong arts community / reputation for creative / alternative / lifestyle
- Spectacular camping sites / boutique accommodation – aspirational
- Dungog & villages





Challenges / Issues

- Limited funds & resources / dependence on volunteers
- Population growth pressure on the area
- Gloucester recognised gateway
- Increasing competition from surrounding LGAs
- Limited attraction base
- Attractions not achieving full potential
- Accommodation capacity constraints
- Aging infrastructure toilets, picnic facilities, VIC
- Not leveraging emerging markets
- Low yield visitors
- Improving safety for residents and visitors
- Disjointed marketing and promotion









Positioning

The Shire's offers visitors the opportunity to take 'time out' - to escape, relax and reconnect - to get back to basics, in a spectacular setting.

Visitors are invited to:

- Experience the Shire's World Heritage listed rainforest, pristine creeks and rivers, and fresh, crisp, clean air.
- Stay in amazing places.
- Be active; be creative; challenge themselves.
- Experience a tree-change: sophisticated country living at its best.

ESSENCE A breath of fresh air PERSONALITY Friendly, Warm, Welcoming Active and Creative CORE VALUES Passionate, appreciative, and protective of our stunning natural environment and our quality lifestyle

CONSUMER BENEFITS

Time out: to relax, re-invigorate, reconnect with nature, family and friends
 A slice of heaven close to home: easily accessed by road, rail and air

 Live the dream: experience a 'tree-change' – rural and bushland living at its best;
 be part of our friendly, welcoming communities; sample locally grown produce;
 Be active – challenge yourself. Be creative – our arts community is vibrant and thriving

KEY ATTRIBUTES

World Heritage rainforest; fresh, crisp, clean air; pristine creeks and rivers; prolific birds and wildlife Authentic country towns and villages with friendly, welcoming communities; rich heritage; vibrant culture Sophisticated country living – fresh produce; contemporary eateries; vibrant, eclectic shops Amazing places to stay – primitive bush camping by crystal clear rivers; stone cabins with open fires; tree houses surrounded by birdlife; heritage cottages with big verandahs and stunning views; luxury houses A place to do: camping, cycling, mountain biking, bushwalking, horse riding, paddling, fishing, bird watching

Strategic Priorities

Ensure that the framework and resources needed to coordinate and drive growth in the visitor economy are in place

Strengthen Dungog and the villages as both visitor destinations and service centres

Consolidate Dungog Shire as a destination for outdoor, adventure and nature-based activities

Foster arts and cultural tourism

Grow the events sector

Leverage emerging markets – Caravans & RVS, touring motorcycles, agri tourism, accessible tourism

Ensure that the infrastructure, facilities and services needed to support growth of the visitor economy are in place

Continue to build industry capacity

Market growth and development supported by effective marketing and promotion



Placemaking: Dungog

- Dungog vibrant, historic country town, creative, gateway, MTB / cycle hub
- Infrastructure creatively themed
- Cycleway / shared pathway linkages



















Placemaking: Clarence Town

- River town and anchor attraction for paddling & fishing / Williams River Canoe Trail
- Leverage National Parks & State Forests MTB, horses, 4WD
- Williams River holiday park iconic camping experience






Placemaking: Gresford

- Destination for the touring caravan and RV markets
- Family friendly destination
- Promote showground as a venue
- Improve river access points





Placemaking: Paterson

- Day trip destination for regional residents in conjunction with Morpeth, Tocal, Hinton
- Leverage rail access to encourage regional residents and walking groups
- Leverage Maitland CC DMP initiatives paddling hub at Morpeth, RV / caravans, agri-tourism
- Williams River canoe trail Paterson to Clarence Town






Cycle Tourism

- MTB Park
- Network of local day rides
- Rail access / air access / proximity to population centres
- Pedalfest
- World heritage brand



- On-going development at the Common
- Common linked to the town centre
- Supporting infrastructure
- Product development







Cycle Tourism – Product development

Additional flow tracks at the Common

Down hill experiences

Clarence Town as a focal point

Skills / Technical Park

EPIC (wilderness trail)





What makes an EPIC. epic?


The EPICS designation is designed to recognize the most adventurous and special of rides.

Critôria

Demanding, mostly singletrack trail experience
 in a natural setting

- Denotes a true backcountry riding experience in remote settings
- One that is technically and physically challenging
- More than 80 percent singletrack
- At least 20 miles in length
- EPICS route is mapped on mtbproject.com or other online source





Gravel grinding



Equine Tourism

- Places to ride: Columbey NP, Wallaroo NP, Dungog Common, State Forests, private property
- Places to stay: Dungog + Gresford Showgrounds, Lostock Scout Camp potentially private property.
- Horse events: Clarence Town, Dungog, Gresford, Paterson, Lostock
- Growing horse ownership: Hunter region
- Active Clubs in the Region












Opportunities

- Identify and promote horse-riding facilities and trails within Dungog Shire, similar in concept to the Local Rides (cycling routes) promoted by Ride Dungog. As part of this:
 - Lostock Dam area.
 - Direct market to horse riding clubs and associations and post information on relevant horse-riding websites.
- Holiday with your horse: Dungog Showground, Lostock Scout Camp – potential for rural properties
- Camping area for people with horses at Clarence Town
- Build the horse events market
- Provide additional facilities eg: a covered arena, cross country course to support and stimulate growth in equine events.
- Develop a multi-day trail riding event, similar in concept to the Weddin Mountains Muster.


INVESTIGATE

- Showground Common link safe trail
- Separating horses & mountain bikes horse entry / float parking near the saleyards

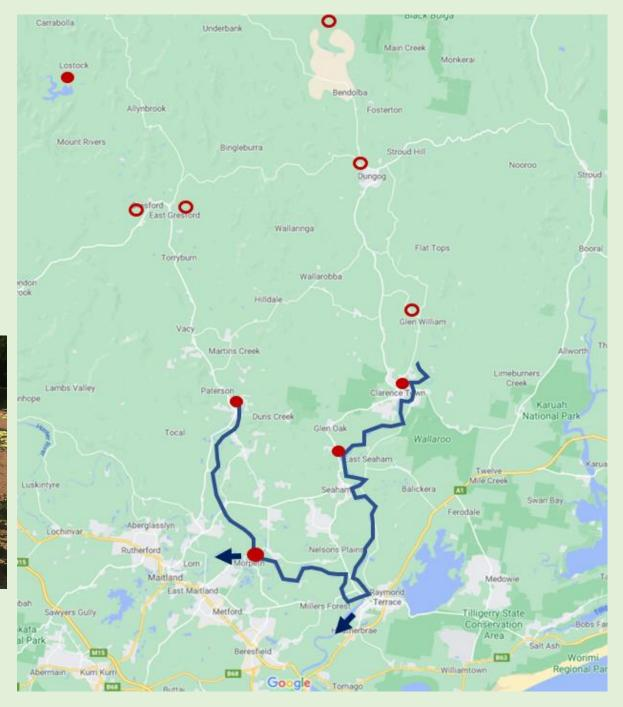


Paddle Tourism

White water – upper reaches – water levels Navigable water – downstream of Paterson, Clarence Town Lostock Dam Waterholes throughout the Shire – recreation Seaham – canoe facilities Morpeth – proposed paddling hub Potential for canoe trails







Arts & cultural tourism

- Growing reputation + assets to work with
- Groundswell of initiatives + energy
- Creative industry driver of tree change
- Incorporate into place making
- Local and regional arts trails
- Arts / Creative activities and events
- Re-build the film events and activities
- Boutique live music scene
- Artist in residence












Pilchers Reserve


- Unique strong point of difference
- Council controlled
- Close to Dungog access by rail
- Make it exclusive opportunity for a guided tour business













Caravans & RVS

Growth market – domestic and international (longer term) Travels outside of peak Time to explore / willing to spend Propensity to stay in small towns & villages Travelling with bikes, canoes, pets

Opportunities:

- Towns as hubs for exploring Gresford base for Allyn & Paterson River valleys, Dungog for Upper Williams
- Paterson meeting the need in Maitland
- Licensed clubs / pubs providing sites as 'ancillary' uses;
 Overnight areas for self contained rigs
- Overflow / temporary sites in peak times and for events
- Caravan and RV rallies
- Accreditation RV Friendly Localities and RV Friendly Destinations

DUNGOG NEEDS TO BE CARAVAN FRIENDLY





Caravans & RVS





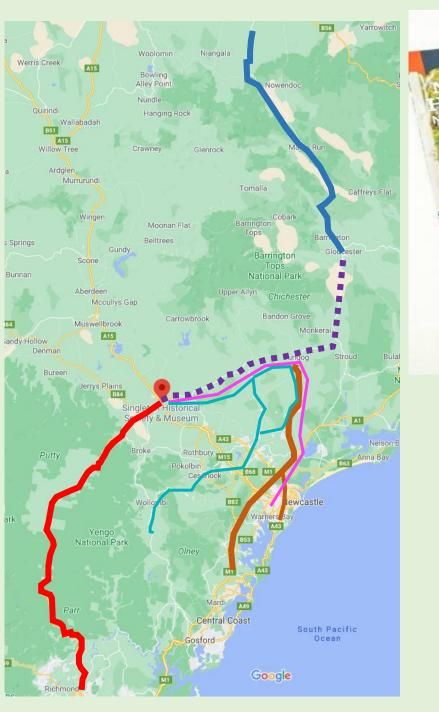


Motorcycle Touring

High yield market Leverage the heavy lifting already done be neighbours

Trail bikes – greater propensity to stay in the Shire







Accessible tourism

High yield, high growth market Opportunity – accessible adventure / outdoor tourism destination













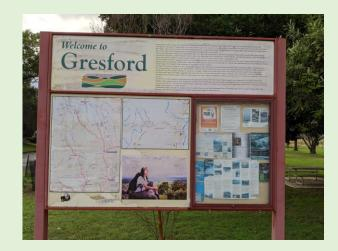


Information Services / VIC

VIC needs to be re-vamped

New information directories

Additional information & promotional material







Information Services / VIC







Other

Road priorities River access Signage **Telecommunications Visitor + resident safety EV charging stations** Marketing and promotion **Industry development**



Next Steps

- **DRT + Council feedback**
- Finalise draft + add images
- Circulation to other stakeholders
- **Review feedback**
- **Finalise document**
- **DRT** adopted
- **Council adopted**
- **Other organisations?**
- Joint logos







Questions / Discussion